

Day Ride to Sutter Buttes and Capay Valley Lunch at Road Trip Bar & Grill Friday October 22th One Last Ride for 2021

Dan Roberts, the Breckons and Oravecs are leading a ride through the Sutter Buttes and Capay Valley on Friday October 22th. If you would like to join us, get a close up view of the Sutter Buttes and Capay Valley, and have a fun lunch, bring your sports car and come along. We will leave from Orchard Creek at 10:30 am.

To Sign Up Send an Email to Tom Breckon (Email Address is in the Roster)

Our stop for lunch will be at the Road Trip Bar & Grill in Capay. This restaurant is wonderful. We passed by numerous times but tried it only after Dan recommended it. What a surprise! Despite its unassuming exterior, the inside is country-western motif, bright, clean and fun. The service was great. It has a fairly large menu to choose from, and the food is good. It has 4 ½ stars on both Yelp and TripAdvisor. Wish we tried it sooner!

This road trip will be in three segments, staying on the smaller roads as much as possible.

- First, we will head north from Orchard Creek through Nicolas, Mt. Vernon and through the Sutter Buttes, and stop at Granzella's in Williams for a break (about 1 hour 40 min).
- Then we will continue west on Hwy 20 and south through Capay Valley on Hwy 16 to the Road Trip Bar Grill for a 2 PM lunch (about 1 hour)
- Finally, we will head home through Knights Landing and again through Nicolas (about 1 hour 20 min).

Please remember to bring your COVID Vaccine card or a copy of your card with you. We will check that all participants are fully vaccinated.

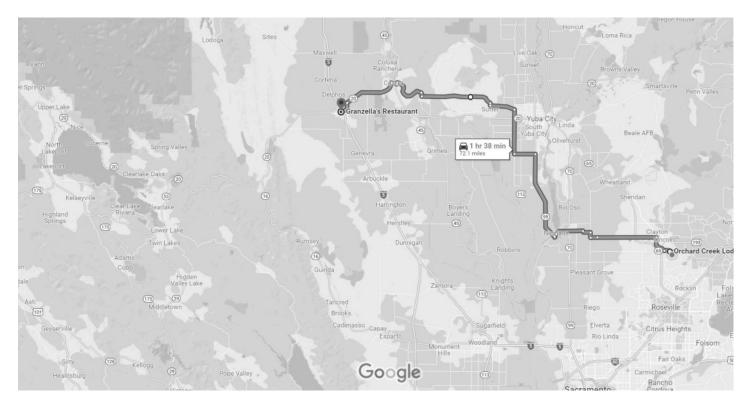
We have room for 20 cars, 40 people.



Hope to see you then!

Leg # 1

Google Maps Orchard Creek Lodge to Granzella's Restaurant Drive 72.1 miles, 1 hr 38 min



Map data ©2021 Google 5 mi

Orchard Creek Lodge

965 Orchard Creek Ln, Lincoln, CA 95648

From Orchard Creek Lodge, Turn Left onto Dell Webb Blvd and go 0.8 Miles

Take Nicolaus Rd, CA-99 N, S Township Rd, Butte House Rd, ... and State Hwy 20 W to 6th St in Williams

1 hr 39 min (71.9 mi)

	5.	Turn right onto E Joiner Pkwy
--	----	-------------------------------

– 2.6 mi

- **1** 6. Use the left 2 lanes to turn left onto Nicolaus Rd
 - 8.4 mi
- 7. Continue onto Marcum Rd

	8.	Turn right onto Pleasant Grove Rd
--	----	-----------------------------------

			— 0.8 mi
٦	9.	Turn left onto Nicolaus Ave	
4	10.	Turn left to stay on Nicolaus Ave	— 1.2 mi
t	11.	Continue onto Garden Hwy	— 3.9 mi
4	12.	Turn left	— 0.4 mi
\$	13.	Merge onto CA-99 N	— 0.3 mi
4	14.	Turn left onto Oswald Rd	— 12.8 mi
L,	15.	Turn right onto S Township Rd	— 3.0 mi
•	16.	Turn left onto Butte House Rd	— 6.3 mi
L,	17.	Turn right onto Acacia Ave	— 3.6 mi
ኻ	18.	Acacia Ave turns slightly left and become Rd	— 0.3 mi es Pass
r*	19.	Turn right onto Marty Rd	— 10.2 mi
t	20.	Continue onto Butte Slough Rd	— 0.6 mi
4	21.	Turn left onto River Rd	— 5.1 mi
t	22.	Continue onto Bridge St	— 0.2 mi
r	23.	Turn right onto CA-45 N/State Hwy 20 W/ St	328 ft 'Market
4	24.	Turn left onto State Hwy 20 W/10th St Continue to follow State Hwy 20 W	—— 0.8 mi
۴	25.	Turn left onto Husted Rd	— 7.5 mi
r*	26.	Turn right onto E St	— 1.0 mi
	0	Pass by Burger King (on the right in 0.8 mi)	— 0.9 mi

Look left! The bridge railing hides the cross traffic.

Traffic on Hwy 20 turning in front of you does not have a stop sign.

₱ 27. Turn right onto 6th St

Control 28. Turn rightControl Destination will be on the right

- 144 ft

328 ft

Granzella's Restaurant

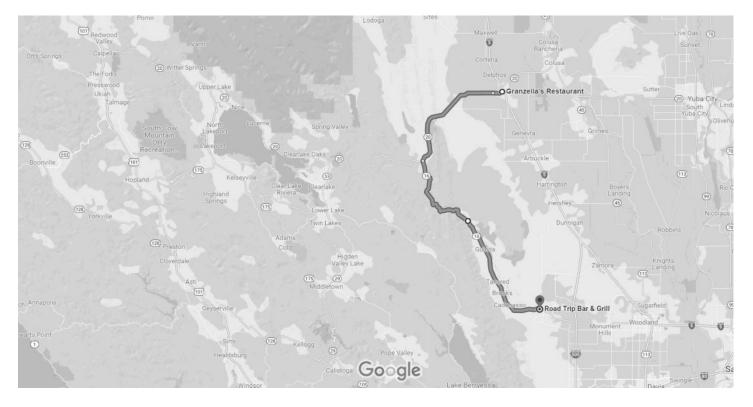
451 6th St, Williams, CA 95987

Leg # 2

Google Maps

S Granzella's Restaurant to Road Trip Bar & Grill

Drive 51.5 miles, 1 hr 1 min

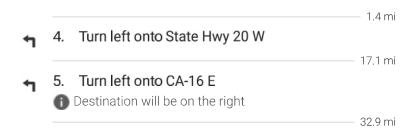


Map data ©2021 Google 5 mi

Granzella's Restaurant

451 6th St, Williams, CA 95987

From wherever you parked, follow your group back to Business 20 and turn right.



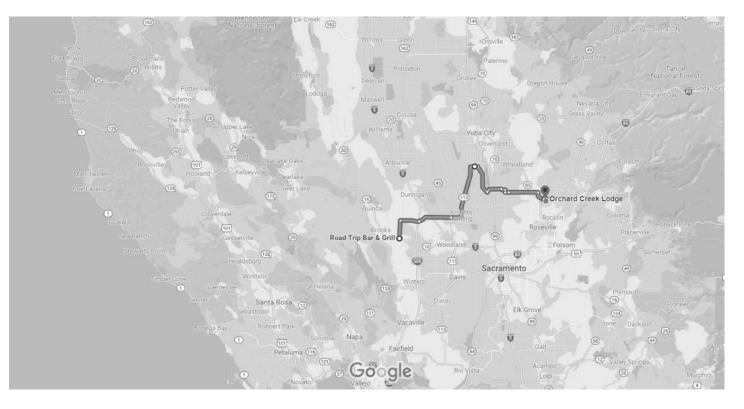
Road Trip Bar & Grill 24989 CA-16, Capay, CA 95607

Leg # 3

Google Maps

s Road Trip Bar & Grill to Orchard Creek Lodge

Drive 68.1 miles, 1 hr 20 min



Map data ©2021 Google 10 mi

Road Trip Bar & Grill

24989 CA-16, Capay, CA 95607

Take Co Rd 85, Co Rd 14, Co Hwy E10, CA-113 N, ... and Nicolaus Ave to Orchard Creek Ln in Lincoln

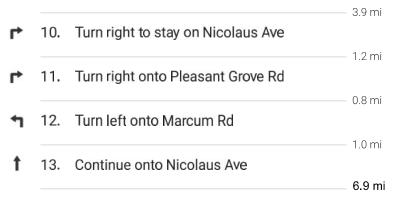
		1 hr 21 mi	n (67.9 mi)
t	1.	Head east on CA-16 E toward Co Rd 85	
4	2.	Turn left onto Co Rd 85	56 ft
r+	3.	Turn right onto Co Rd 14	— 5.1 mi
t	4.	Continue onto Co Hwy E10	— 5.5 mi
4	5.	Turn left onto CA-113 N	— 9.6 mi — 19.8 mi
*	6.	Turn right to merge onto CA-99 S toward Sacramento	
r	7.	Take the exit toward Nicolaus	— 8.3 mi
r*	8.	Turn right onto Garden Hwy	— 0.3 mi
			— 0.6 mi

County Road 85 is a turn to the left from CA 16, almost right in front of the restaurant.

Watch for traffic coming from both directions when making left turns on 113! The group leaders will slow and wait for everyone to get through the turns.

1 9. Continue onto 1st St/Nicolaus Ave

Continue to follow Nicolaus Ave



Turn right on Nelson Lane, get on Hwy 65 and head home as you wish.

If you still have a borrowed club radio, please return to Tom Breckon any time next week.